

1:1500 (A1)

Drawing No.

319-0102-00-L-01-RP001

Date

05.08.2022

Drawn

M.N M.B.

Checked

Revision

Project Name

Briody Drive, Torquay

Drawing Title

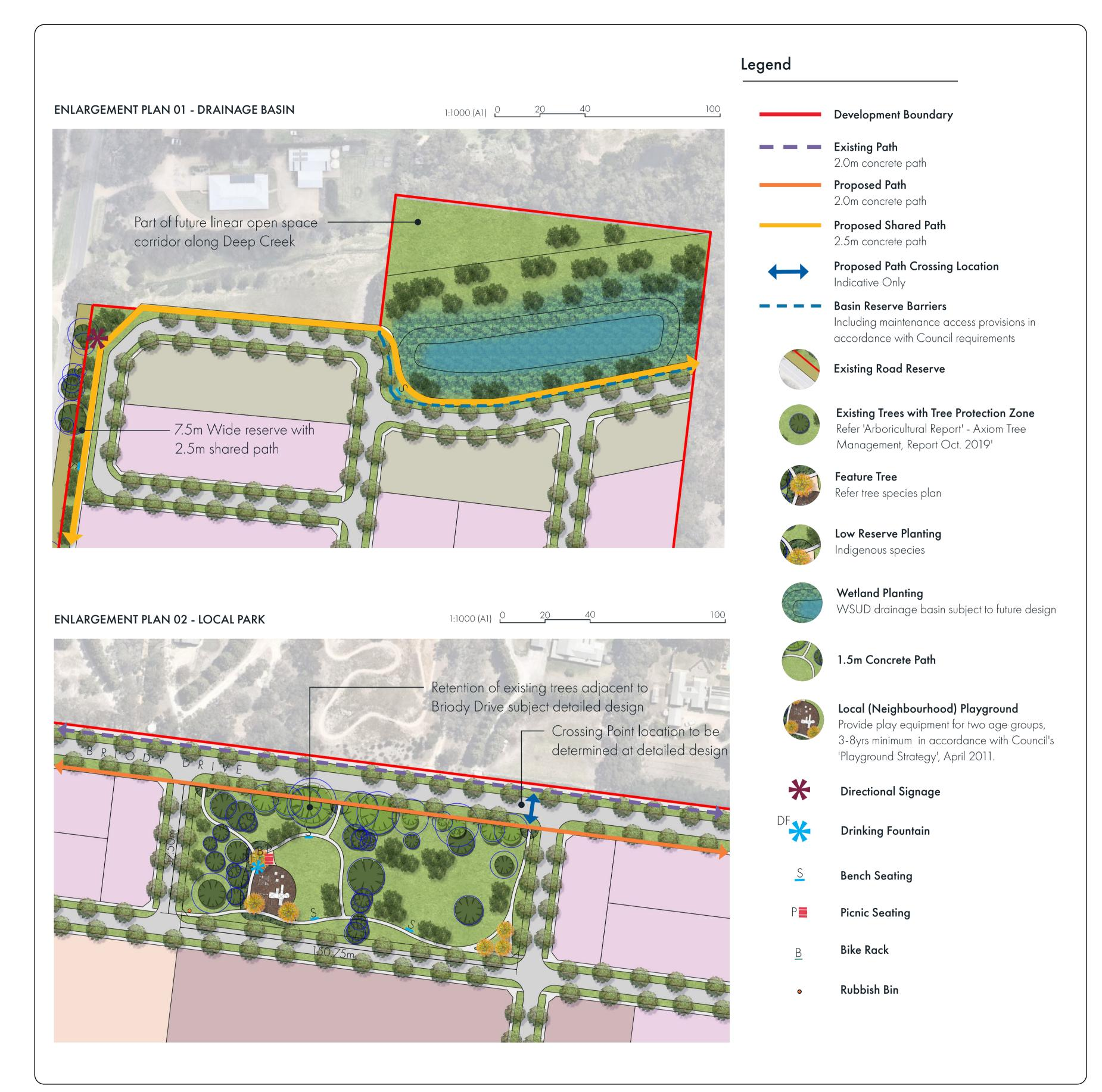
Landscape Masterplan

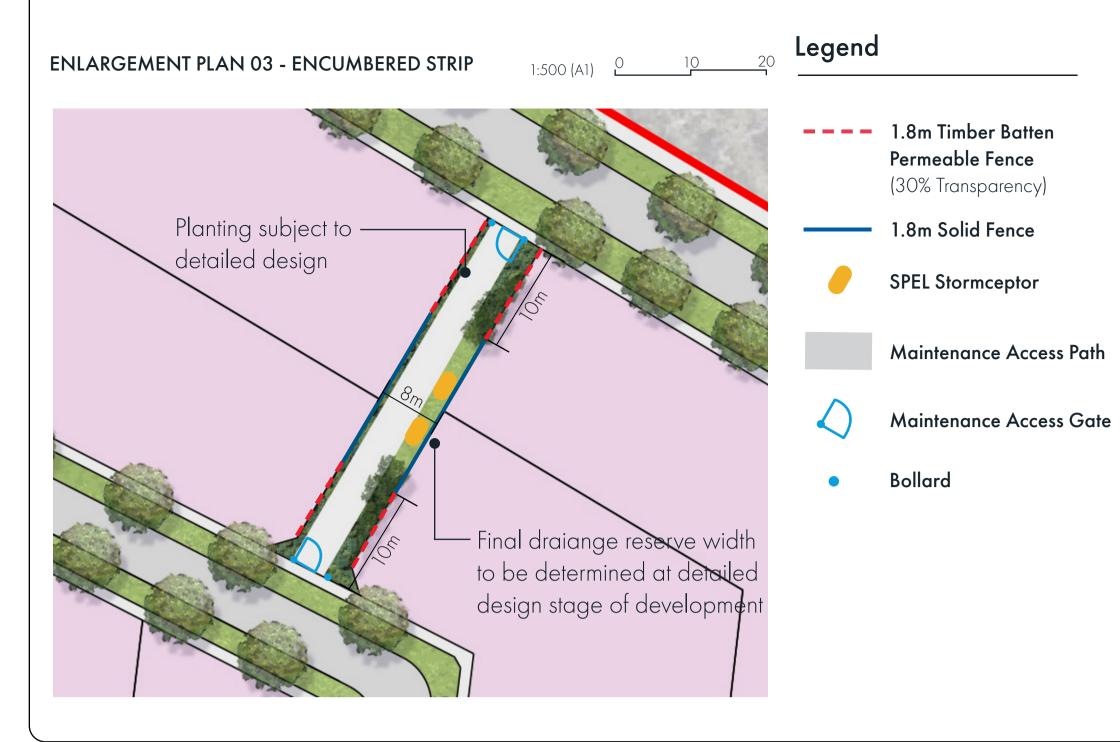


Scale

Project Principal

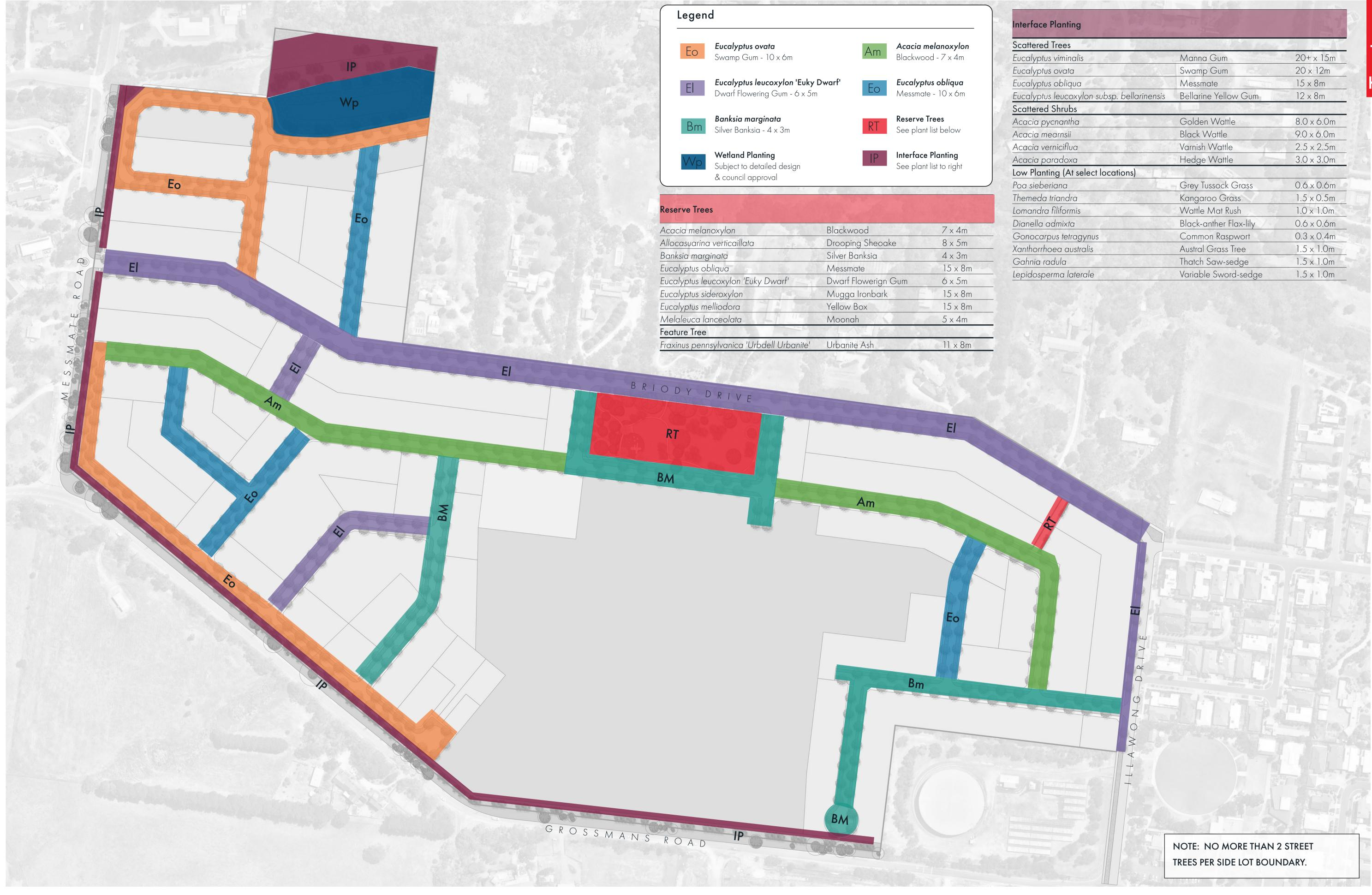
A.W



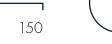


Drawing Title Drawn Drawn Drawn Drawn Drawn Drawn Checked Project Principal Scale





Project Name Revision Date Project Principal Drawing Title Drawing No. Checked Scale Drawn 1:1500 (A1)



Tree Species Masterplan Briody Drive, Torquay 319-0102-00-L-01-RP001

05.08.2022

M.N M.B.

A.W.

0 30





TIMBER POST & RAIL FENCE
To be provided between reserve and existing road reserve.

IMAGERY INDICATIVE ONLY SUBJECT TO DETAILED DESIGN



PERMEABLE FENCE



1.8m SOLID FENCE



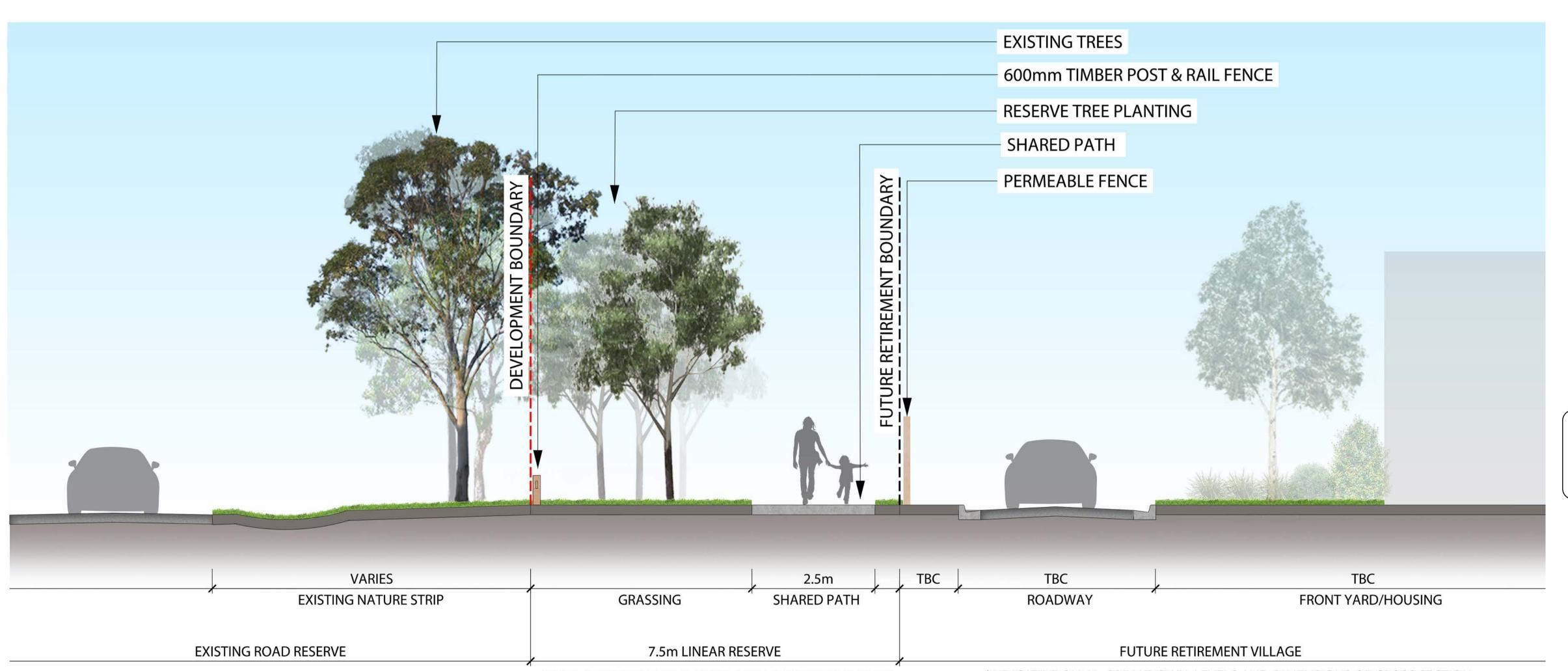
KEY PLAN

1 VEHICLE GATE

PEDESTRIAN ACCESS & EMERGENCY EGRESS ONLY

IMAGERY INDICATIVE ONLY SUBJECT TO DETAILED DESIGN

IMAGERY INDICATIVE ONLY SUBJECT TO DETAILED DESIGN



Future homes within the retirement village will be designed to front the internal road as much as practically possible to provide for surveillance of the shared path and landscape corridor along Grossmans Road'

LINEAR OPEN SPACE & RETIREMENT INTERFACE

NOTE: ALIGNMENT OF SHARED PATH IS INDICATIVE ONLY.
THE FINAL DESIGN AND ALIGNMENT WILL VARY
SUBJECT TO AVOIDING / MINIMISING VEGETATION
LOSS AT THE DETAILED DESIGN STAGE.

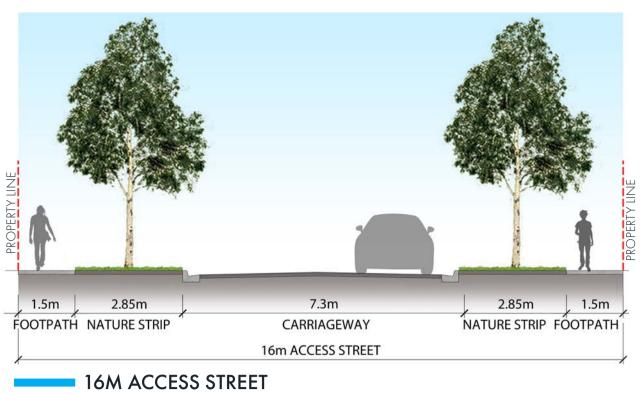
(INDICATIVE ONLY - BREAKDOWN, LEVELS AND DIMENSIONS OF CROSS SECTION TO BE RESOLVED AS PART OF FUTURE PLANNING PERMIT APPLICATION)

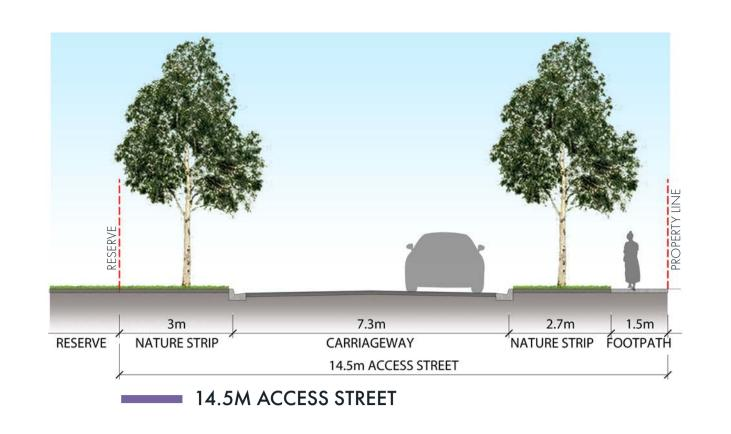
Drawing Title Drawn Date Drawn Checked Project Principal Scale

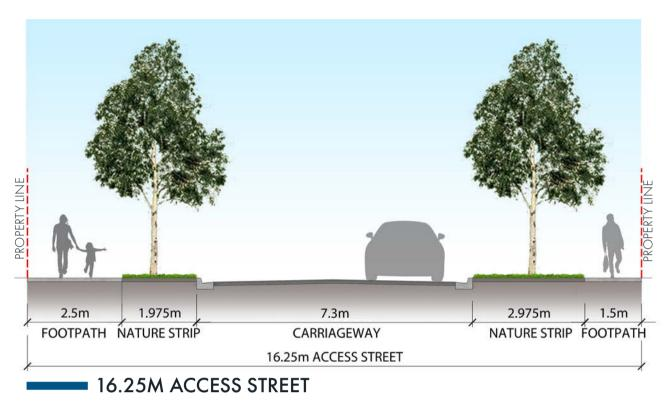
Fence InterfaceBriody Drive, Torquay
319-0102-00-L-01-RP001
17
05.08.2022
M.N
M.B.
A.W.

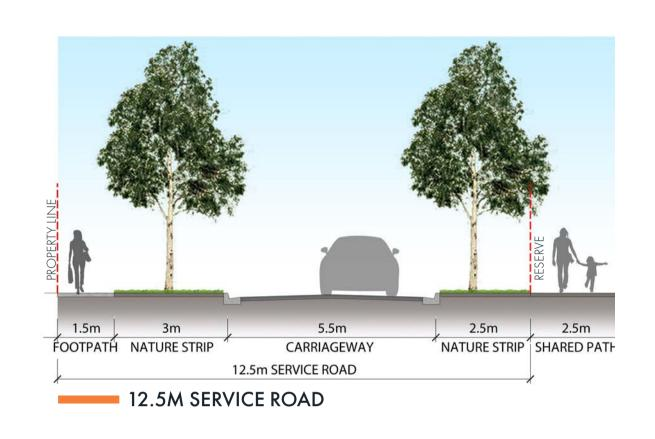


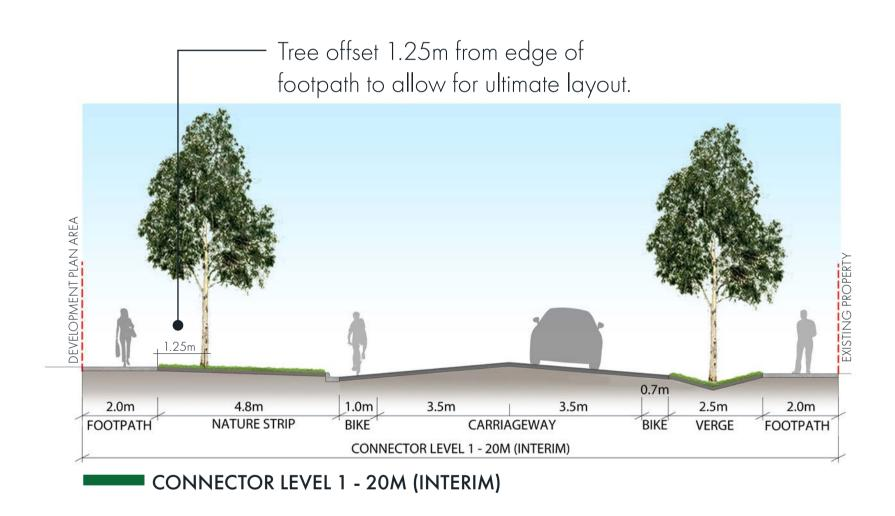


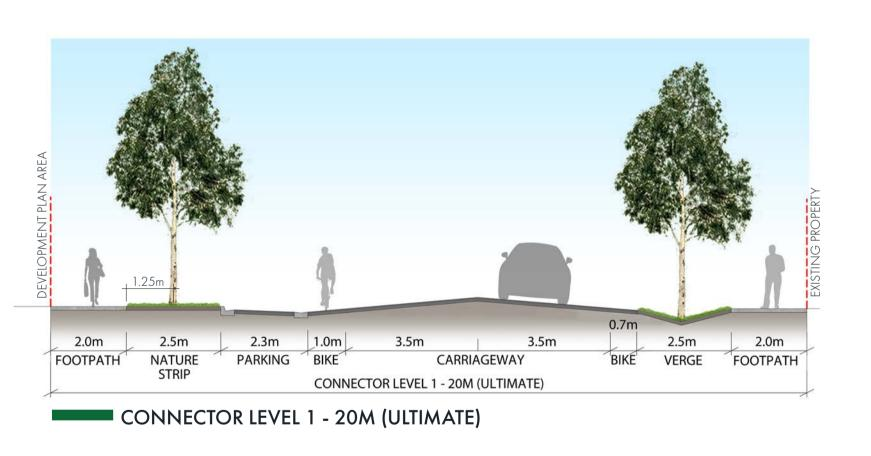


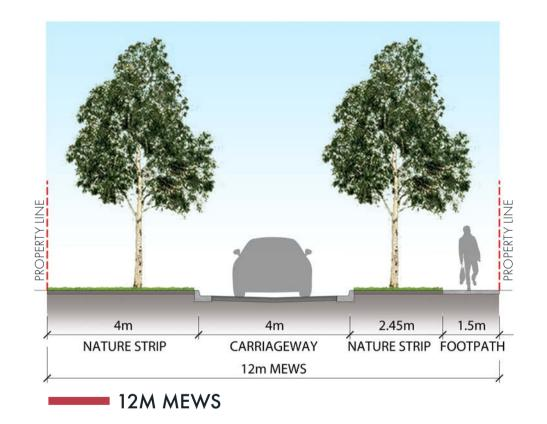












Drawing Title Drawn Date Drawn Checked Project Principal Scale

 Streetscape Sections
 Briody Drive, Torquay
 319-0102-00-L-01-RP001
 17
 05.08.2022
 M.N. M.B.
 A.W.

